




Disclaimer: The information conveyed by this map is regional in nature and is not suitable for use in site specific evaluations. The map should only by interpreted in conjunction with the accompanying written report.

_Quinte\GIS\MXDs\City Date: August 2004© 2004 Queen's Printer for Ontario



G:\Projects\2003\031-119004

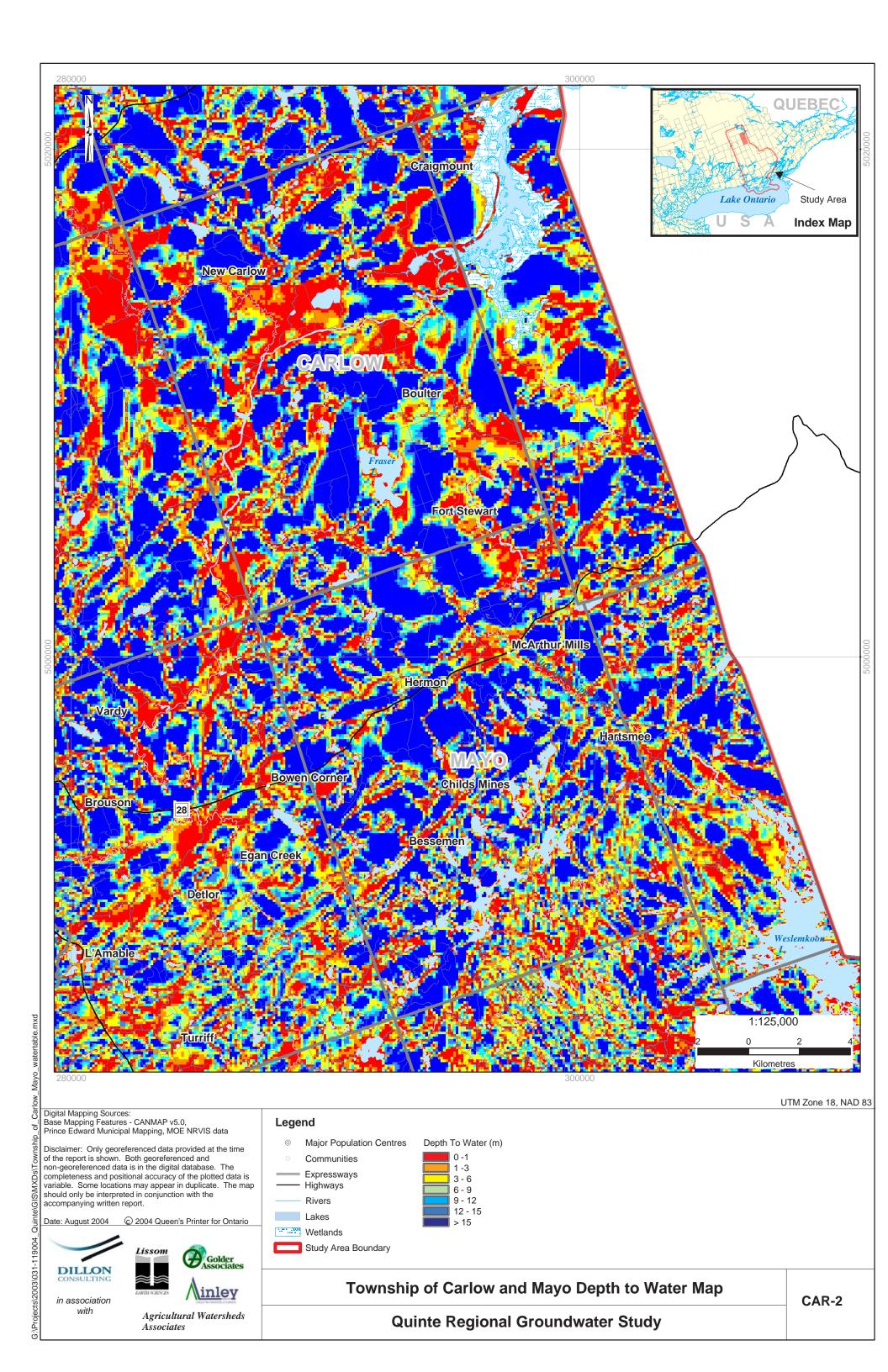


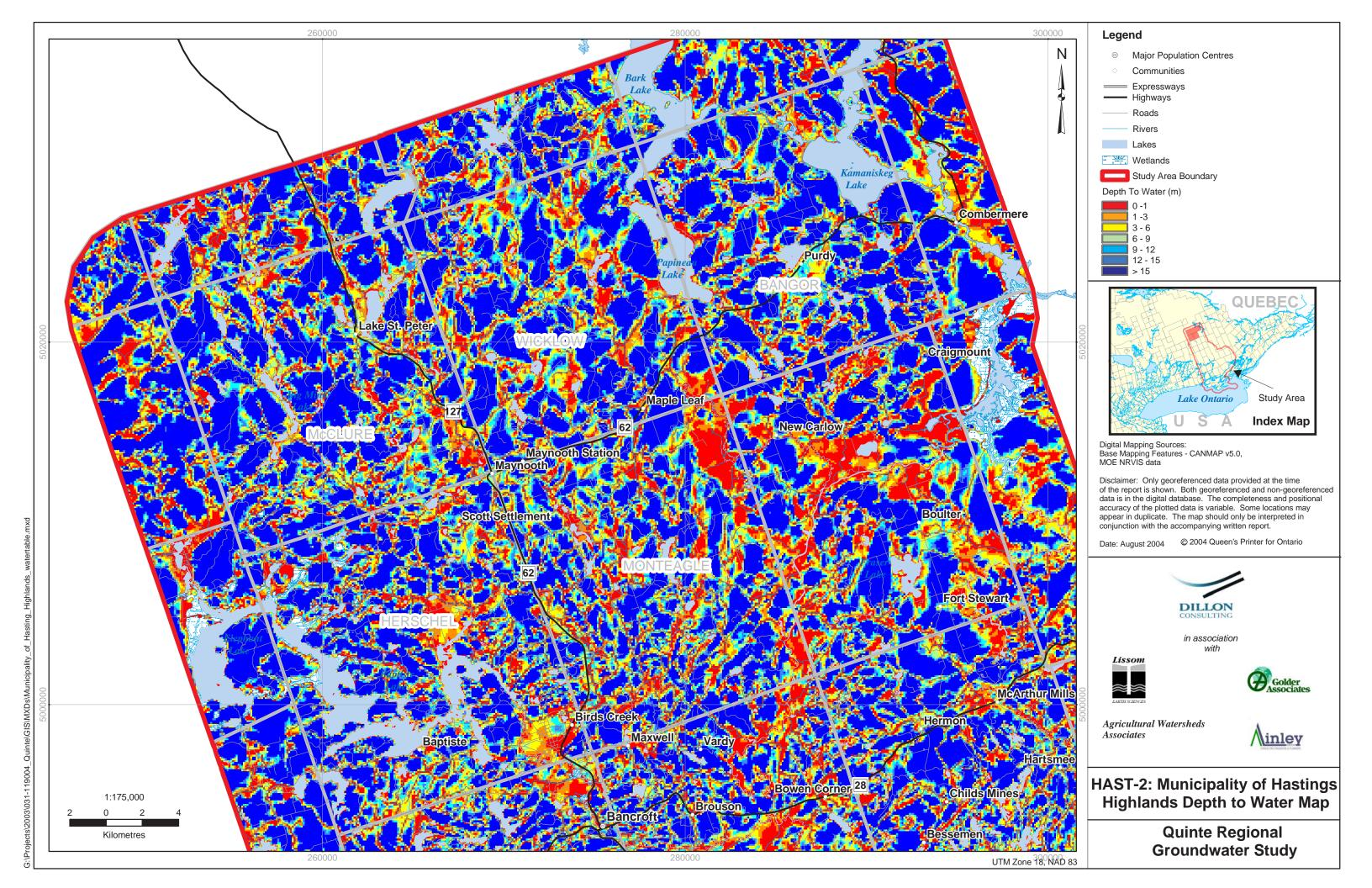


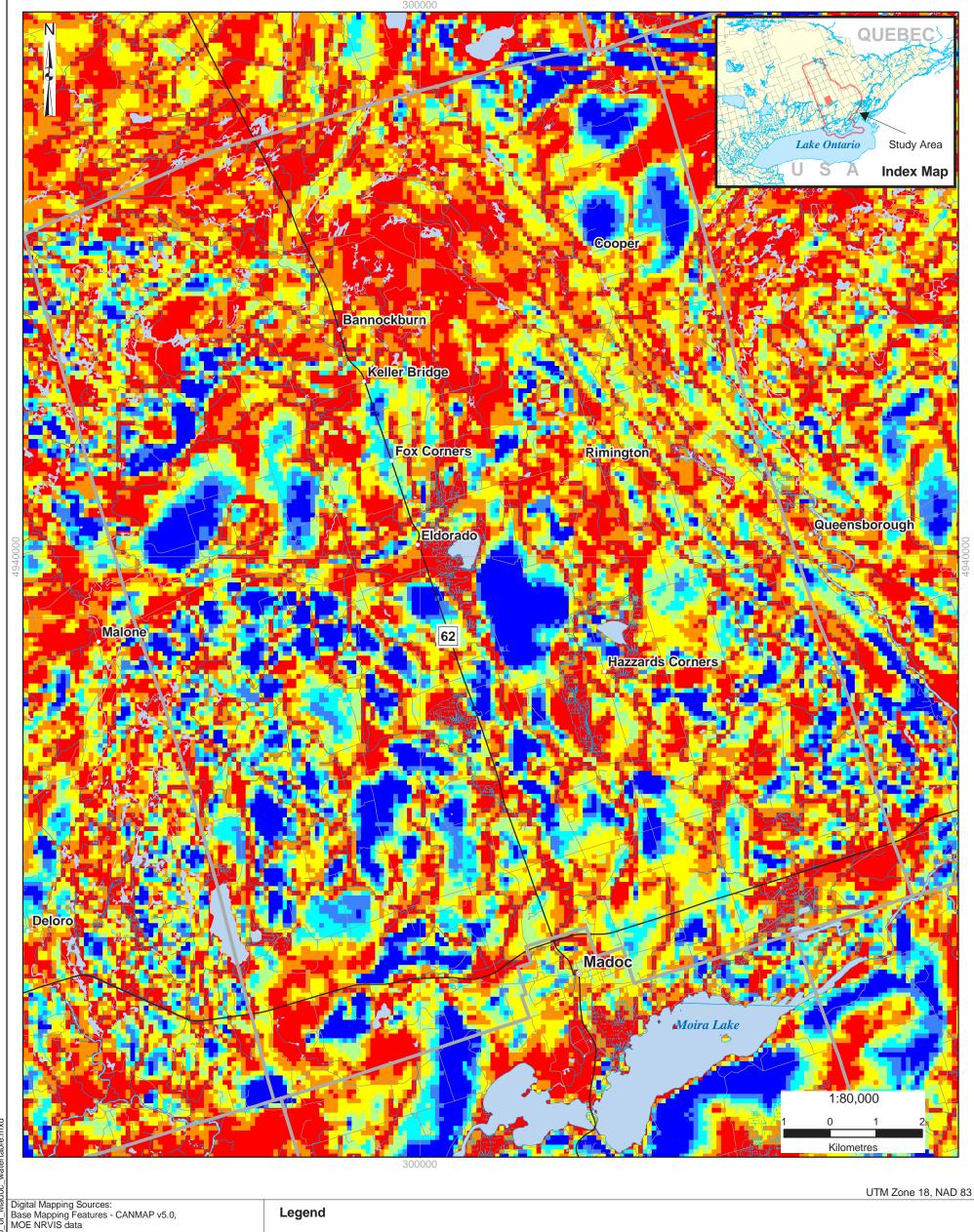
Note: Data shown as average value over 100m x 100m grid. **City of Belleville - Depth To Water**

Quinte Regional Groundwater Study

BEL-2







Disclaimer: Only georeferenced data provided at the time of the report is shown. Both georeferenced and non-georeferenced data is in the digital database. The completeness and positional accuracy of the plotted data is variable. Some locations may appear in duplicate. The map should only be interpreted in conjunction with the accompanying written report.

Date: August 2004 © 2004 Queen's Printer for Ontario



in association

with





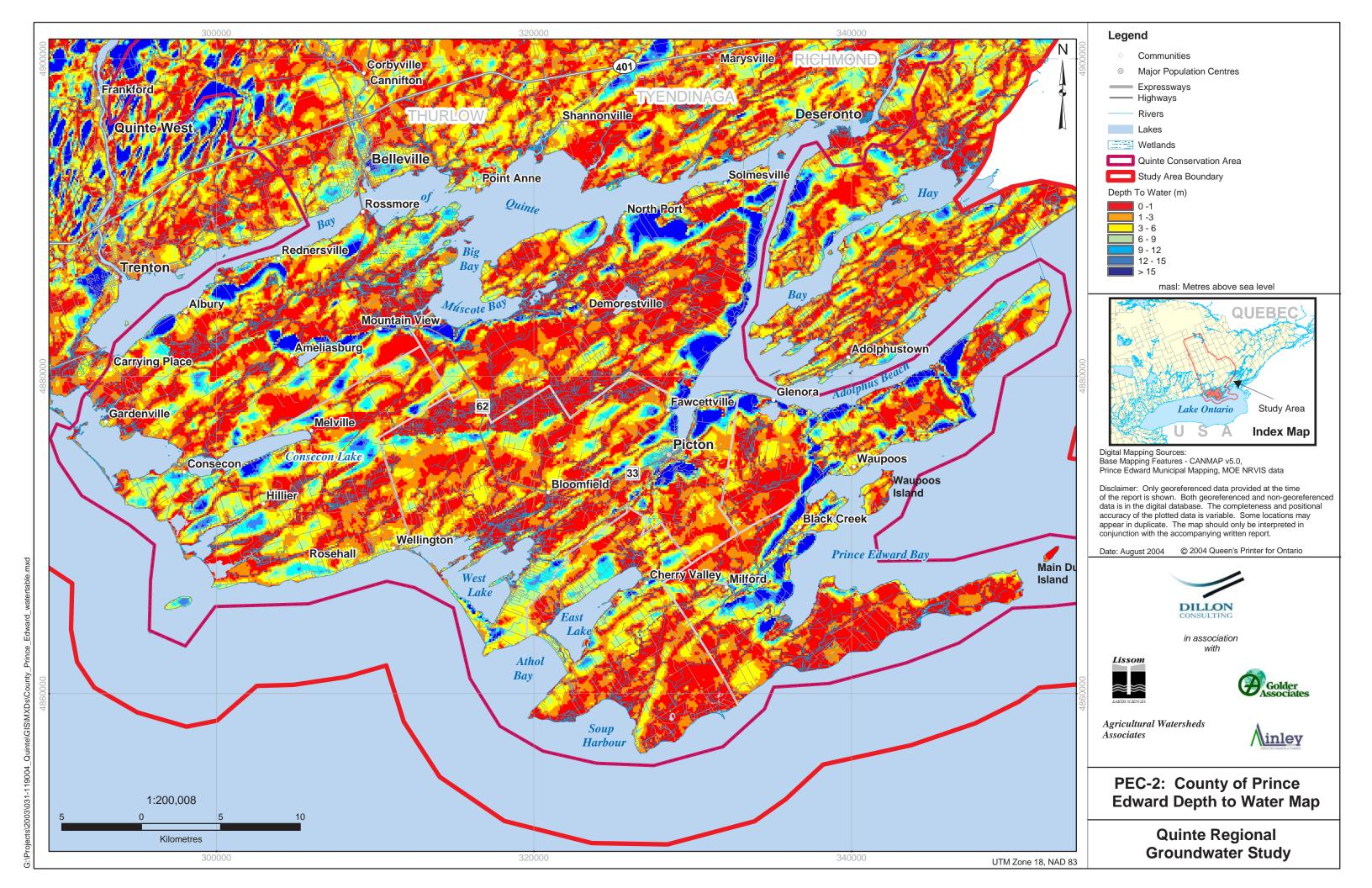
Agricultural Watersheds Associates Major Population Centres
Communities
Expressways
Highways
Roads
Rivers
Lakes
Depth To Water (m)
0 -1
1 -3
3 - 6
6 - 9
9 - 12
12 - 15
> 15

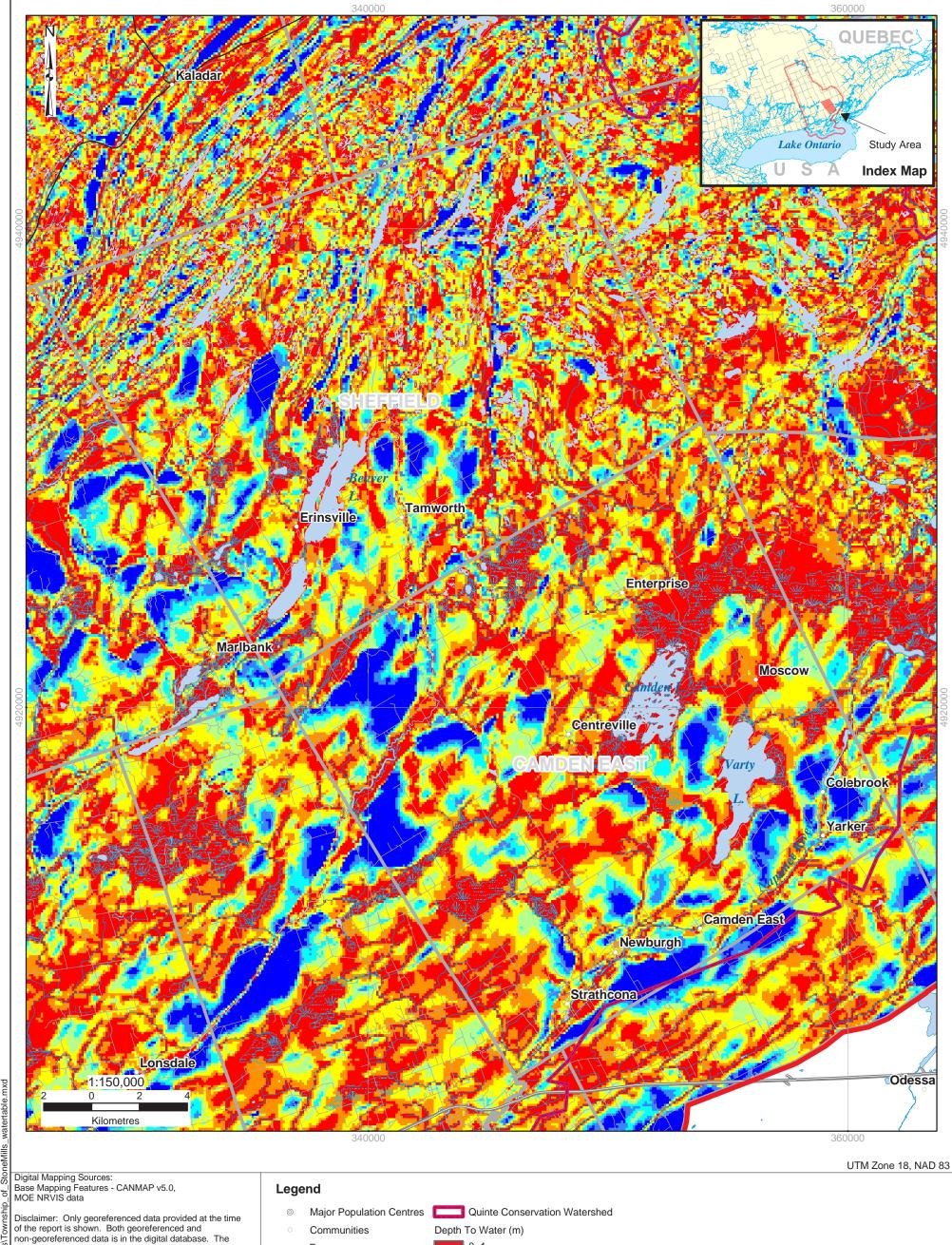
Wetlands

Township of Madoc Depth to Water Map

Quinte Regional Groundwater Study

MAD-2








Golder Associates

Depth To Water (m) Communities Expressways 1 -3 Highways 3 - 6 Rivers 6 - 9 Lakes 9 - 12 12 - 15 Wetlands > 15 Study Area Boundary masl: Metres above sea level

Township of Stone Mills Depth to Water Map

Quinte Regional Groundwater Study

STN-2



> 15

Municipality of Tweed Depth to Water Map

Quinte Regional Groundwater Study

masl: Metres above sea level

TWD-2

Wetlands

Study Area Boundary

G:\Projects\2003\031-119004_ DILLON in association

with

Lissom

Associates

Agricultural Watersheds

